NATIONAL



# A new ITRF Web site based on GIS application

X. Collilieux<sup>1</sup>, B. Garayt<sup>1</sup>, Z. Altamimi<sup>1</sup>, B. Cannelle<sup>2</sup>, J. Chatillon<sup>2</sup>, S. Halard<sup>2</sup>, T. Rugi<sup>2</sup>, X. Thauvin<sup>2</sup>

N° EGU2007-A-07292

email: xavier.collilieux@ensg.ign.fr

<sup>1</sup>Institut Géographique National - LAREG, 6-8 Avenue Blaise Pascal, Champs-Sur-Marne, Marne-La-Vallée, 77455 France

<sup>2</sup>Ecole Nationale des Sciences Géographiques- ENSG, 6-8 Avenue Blaise Pascal, Champs-Sur-Marne, Marne-La-Vallée, 77455 France

ECOLE NATIONALE DES SCIENCES GEOGRAPHIQUES

# **Abstract**

Since the early eighties, IGN, hosting the ITRF product center, has maintained a database archiving site information where space geodesy techniques are operating. This database currently contains up to 2700 sites and more than 2900 points with DOMES numbers as a unique identification. This database can be consulted on line at <a href="http://itrf.ensq.ign.fr">http://itrf.ensq.ign.fr</a>.

The current tools have been upgraded thanks to a cartographic server. A GIS application devoted to this database query, has been developed thanks to Mapserver software.

This tool can be used for:

- Educational purpose: The maps of the different ITRF versions can be displayed with a simple click. Technique by technique maps are available as well as the full network map, with or without ITRF velocities in any ITRF since ITRF96.
- Database query: The site/point information is easily displayed. Point description, point acronyms and tie information on the site are notably available.

- Point selection: The request of ITRF coordinates is simplified by a graphical point selection tool. Coordinates at any epoch can be computed and exported in full SINEX files (or simple table) in any ITRF version for which point coordinates have been computed.

# Introduction

The International Terrestrial Reference Frame (ITRF) Web site is devoted to the broadcasting of all ITRF products. ITRF solutions, from ITRF94 to ITRF2005, are available for download as SINEX files (station positions and velocities as well as their full variance—covariance matrix) or tables. The relations linking these ITRS realisations are available as transformation parameter tables. These parameters can be used to transform data expressed in older ITRS realisations to the newest one. All the local tie data used in the ITRF computations are available for download too.

The request of an IERS DOMES number can also be done on line at <a href="http://">http://</a> itrf.ensg.ign.fr/domes\_request.php. The information concerning all points having a DOMES number can be found on the Web site and mainly deal with:

- Point approximate coordinates
- DOMES number, site name
- Co-located points and local tie information
- Point acronym (4-character code or CDP code)
- Reference point description.
- A link to the site Log is also available for every point being part of the IDS, IVS, ILRS, EUREF or IGS network.

A Geographic Information System (GIS) has been developed to help users finding point information more efficiently. It is based on a PostGIS and Mapserver application and has been developed by engineer students of the "Ecole Nationale des Sciences Géographiques".

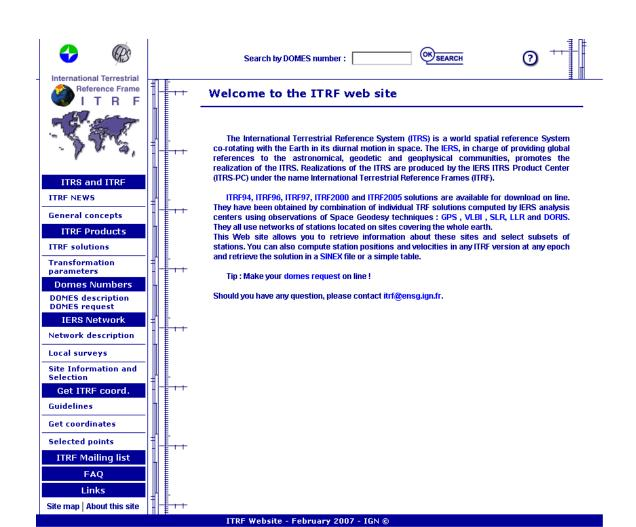


Figure 1 : ITRF web site home page

# What the GIS can do Visualization of the full IERS network: Search by DOMES number : OK SEARCH Sites which host measurement techniques are represented on a map. Point measurement technique is displayed Two Technics GPS Sites Only when only one type of ITRS and ITRF instrument is located on ITRF NEWS the site. When several General concepts ITRF Products instruments are co-located. ITRF solutions the number of techniques Transformation parameters is represented. Domes Numbers DOMES description DOMES request IERS Network Network description Figure 2: GIS application. Map Site Information and Selection of the full network Get ITRF coord. code 92 93 94 96 97 2000 Choose the network to be visualized: Use the navigation tool to visualize a specific region ZOOM + ZOOM - CENTER Zoom by continent -OK SELECT SITES INFO SITES - Zoom by country -

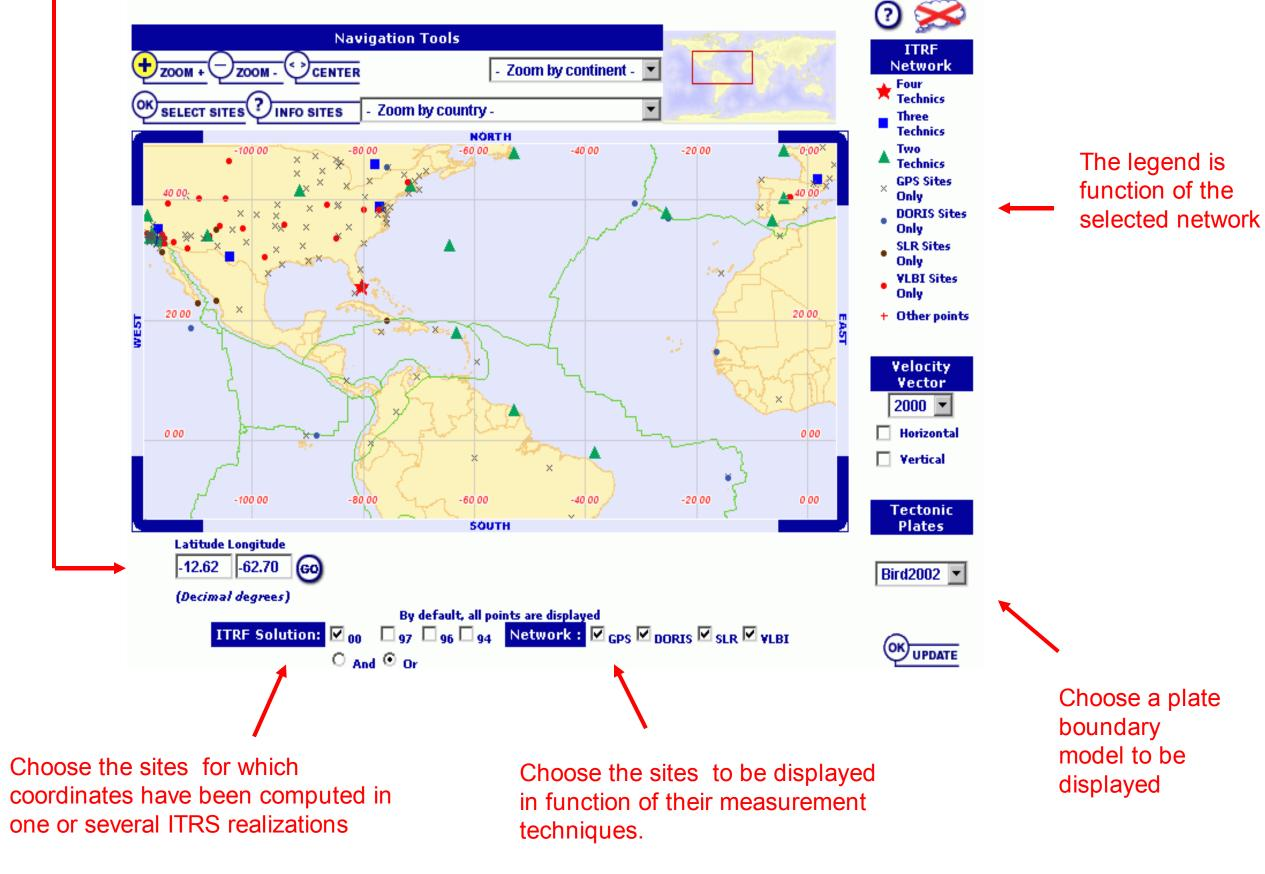


Figure 3: GIS application. Map of the ITRF2000 network.

# **Consult site information**

Click button and click on any site on the map. Site description page will be displayed containing: site name, site approximate coordinates, points located on the site, ITRF solution for which point coordinate has been computed, reference point descriptions and local tie information.

Select points you are interested in, and keep them in a cart for precise coordinate request in any ITRF solutions where these specific point coordinates have been processed.

# Visualization of the ITRF velocity field: | Visualization of the ITRF velocity field: | Visualization Tools | Visualization Tools | Visualization Tools | Visualization Velocity | Visualization Velocity | Visualization Velocity | Visualization | Visualiz

Click SELECT SITES button and select an area by drawing a rectangle. Points of the selected network

and located on the selected sites will be added to the cart. An alternative way to select points is to

# Get ITRF coordinates of the selected points

### Consult at any time the list of selected points

select them from their site description pages.

Selected points are displayed on the current map. The list of selected points can be consulted as below:

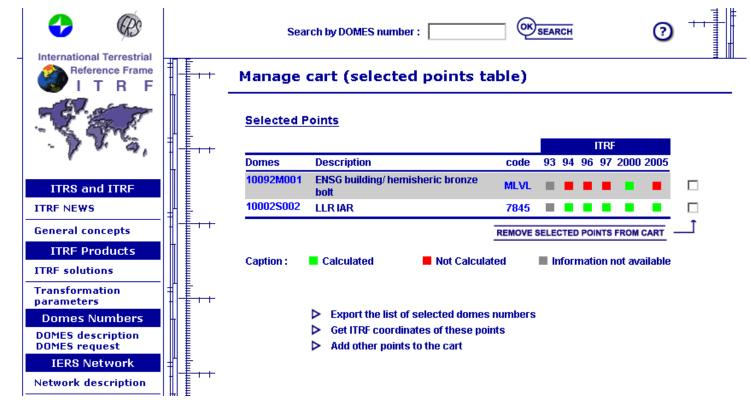


Figure 5: List of selected points.

# Retrieve ITRF coordinates as table or SINEX file at any epoch

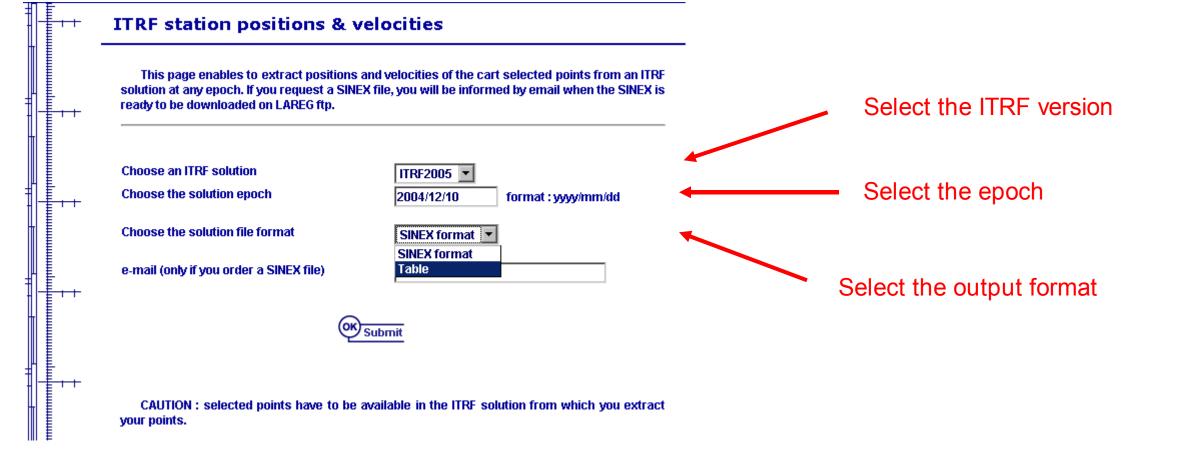


Figure 6: Use the ITRF web site tools to request ITRF coordinates of a specific network at any epoch

### Software used:

- [A] Mapserver home page: http://mapserver.gis.umn.edu/
- [B] PostGIS home page: http://postgis.refractions.net/

## **Associated Web sites:**

- [1] EOPs product center: http://hpiers.obspm.fr/eop-pc/
- [2] IDS: International DORIS Service, http://ids.cls.fr/[3] IERS: International Earth rotation and Reference systems Service, http://www.iers.org

- [4] IGS: International GNSS Service, http://igscb.jpl.nasa.gov/ [5] ILRS: International Laser Ranging Service, http://ilrs.gsfc.nasa.gov/
- [6] IVS: International VLBI Service, http://ivscc.gsfc.nasa.gov/

Ľ.